

30 Greenough Road, Plaistow, NH 03865 Voice: (603) 382-6119 Fax: (603) 382-3334

⚠ Timberlane.net

● @TimberlaneRegional

@TimberlaneRSD

②@TimberlaneRSD

EXECUTIVE SUMMARY

February 18, 2022

COVID Data: Rockingham County as reported by State of NH in coordination with the

NH DPHS "Indoor Face mask Recommendation"

Data as of	Test positivity Rate (Last 7 days) Minimal= <5% Moderate= 5-10% Substantial=>10%	Rate of new cases per 100K Population (last 14 days). Minimal= <50 Moderate=50-100 Substantial = >100	State identified 'Level of Community Transmission"
2/18/22	<mark>8.5%</mark>	<mark>334.1</mark>	Substantial

https://www.covid19.nh.gov/dashboard

COVID Data: Cases within the facility* as reported by District Administration in

coordination with the NH DPHS "Indoor Face mask Recommendation"

# of Cases/ Cluster within last 14 days	Atkinson Academy	Danville School	Pollard School	Sandown Central / TLC	Sandown North	TRHS	TRMS	Total in District schools
2/4/22- 2/18/22	9 cases (7 students, 2 staff)	4 cases (4 students, 0 staff)	8 Cases (8 students, 0 staff)	1 cases (1 student, 0 staff)	7 cases (5 students, 2 staff)	7 cases (6 students, 1 staff, 1 cluster)	6 cases (6 students, 0 staff)	42 cases (37 students, 5 staff, 1 cluster)

^{*}Please note that these numbers reflect the number of TRSD students and staff that are COVID positive and may not necessarily have been in the facility during this time period.



30 Greenough Road, Plaistow, NH 03865 Voice: (603) 382-6119 Fax: (603) 382-3334

⚠ Timberlane.net

@TimberlaneRegional

@TimberlaneRSD

② @TimberlaneRSD

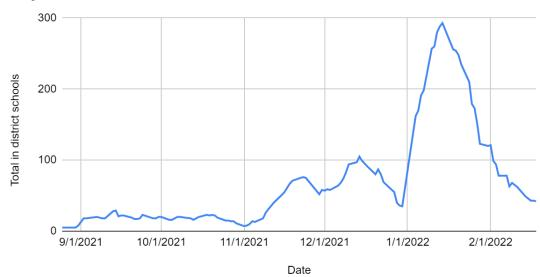
COVID Data: County and Local towns as reported by State of NH and to inform TRSD stakeholders.

	Data as of 2/18/22							
Geographical Distribution	PCR test positivity rate (last 7 days)	Antigen and PCR test positivity rate (last 7 days)	Rate of new cases per 100K Population (last 14 days).	Active Cases Total #	Percentage of individuals fully vaccinated			
Atkinson	Suppressed	11.2%	Rate not calculated	Suppressed (1- 4 cases)	52.3%			
Danville	<mark>0%</mark>	10.1%	Rate not calculated	Suppressed (1- 4 cases)	44.1%			
Plaistow	<mark>5.2%</mark>	22.5%	Rate not calculated	10	42.6%			
Sandown	Suppressed	14.5%	Rate not calculated	6	45.4%			
Total 4 towns	Unable to Calculate	14.6%	Unable to calculate	18-24	46.1%			
Rockingham County	<mark>5.7%</mark>	<mark>8.5%</mark>	334.1	439	55.4%			

^{* &}quot;Data Suppressed: For towns with metric counts between 1-4, data limited to protect the privacy of individuals.

UA- Data unavailable from state website

Total cases associated with district schools over the past 14 days



^{** &}quot;Rate Not Calculated: For towns with cumulative cases between 1-25 in the last 14 days, data limited to protect the privacy of the infected." Per NH State.



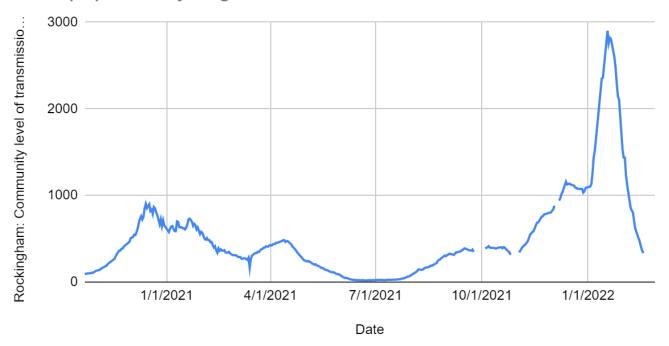
30 Greenough Road, Plaistow, NH 03865 Voice: (603) 382-6119 Fax: (603) 382-3334

⊕ @TimberlaneRegional

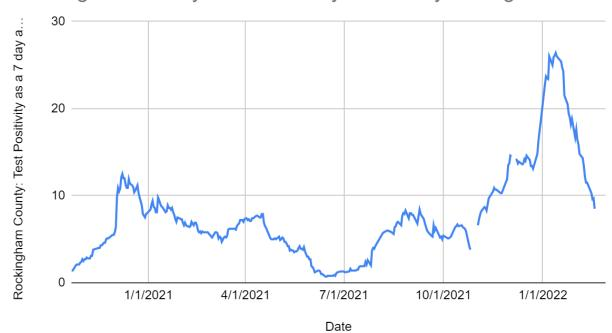
@TimberlaneRSD

2 @TimberlaneRSD

Rockingham: Community level of transmission- new cases per 100k pop. 14 day avg.



Rockingham County: Test Positivity as a 7 day average





30 Greenough Road, Plaistow, NH 03865 Voice: (603) 382-6119 Fax: (603) 382-3334

@TimberlaneRegional

@TimberlaneRSD

②@TimberlaneRSD

Active cases in Atkinson (maximum), Active cases in Danville (maximum), Active cases in Plaistow (maximum), Active Cas...



Max total in the four towns

