

30 Greenough Road, Plaistow, NH 03865 Voice: (603) 382-6119 Fax: (603) 382-3334

⚠ Timberlane.net

❸ @TimberlaneRegional

@TimberlaneRSD

② @TimberlaneRSD

EXECUTIVE SUMMARY

February 23, 2022

COVID Data: Rockingham County as reported by State of NH in coordination with the

NH DPHS "Indoor Face mask Recommendation"

Data as of	Test positivity Rate (Last 7 days) Minimal= <5% Moderate= 5-10% Substantial=>10%	Rate of new cases per 100K Population (last 14 days). Minimal= <50 Moderate=50-100 Substantial = >100	State identified 'Level of Community Transmission"
2/23/22	<mark>7.5%</mark>	<mark>220.2</mark>	<u>Substantial</u>

https://www.covid19.nh.gov/dashboard

COVID Data: Cases within the facility* as reported by District Administration in

coordination with the NH DPHS "Indoor Face mask Recommendation"

# of Cases/ Cluster within last 14 days	Atkinson Academy	Danville School	Pollard School	Sandown Central / TLC	Sandown North	TRHS	TRMS	Total in District schools
2/9/22- 2/23/22	5 cases (4 students, 1 staff)	4 cases (4 students, 0 staff)	5 cases (5 students, 0 staff)	O cases (0 student, 0 staff)	3 cases (3 students, 0 staff)	7 cases (6 students, 1 staff)	5 cases (5 students, 0 staff)	29 cases (27 students, 2 staff)

^{*}Please note that these numbers reflect the number of TRSD students and staff that are COVID positive and may not necessarily have been in the facility during this time period.



30 Greenough Road, Plaistow, NH 03865 Voice: (603) 382-6119 Fax: (603) 382-3334

● ② Timberlane Regional

@TimberlaneRSD

②@TimberlaneRSD

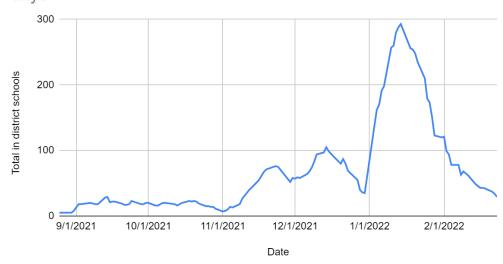
COVID Data: County and Local towns as reported by State of NH and to inform TRSD stakeholders.

	Data as of 2/23/22						
Geographical	PCR test	Antigen and	Rate of new cases	Active Cases	Percentage of		
Distribution	positivity	PCR test	per 100K	Total #	individuals fully		
	rate (last 7	positivity	Population (last 14		vaccinated		
	days)	rate (last 7 days)	days).				
Atkinson	Suppressed	Suppressed	Rate Not	Suppressed	52.3%		
			Calculated				
Danville	Suppressed	Suppressed	Rate Not	0	44.1%		
			Calculated				
Plaistow	Suppressed	4.2%	Rate Not	Suppressed	42.6%		
			Calculated				
Sandown	Suppressed	Suppressed	Rate Not	Suppressed	45.4%		
			Calculated				
Total 4 towns	Unable to	Unable to	Unable to Calculate	Unable to	46.1		
	Calculate	Calculate		Calculate			
Rockingham	<mark>5.5%</mark>	<mark>7.5%</mark>	220.2	210	55.4%		
County							

^{* &}quot;Data Suppressed: For towns with metric counts between 1-4, data limited to protect the privacy of individuals.

UA- Data unavailable from state website

Total cases associated with district schools over the past 14 days



^{** &}quot;Rate Not Calculated: For towns with cumulative cases between 1-25 in the last 14 days, data limited to protect the privacy of the infected." Per NH State.



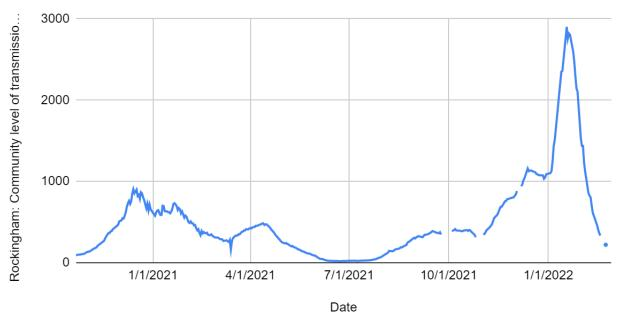
30 Greenough Road, Plaistow, NH 03865 Voice: (603) 382-6119 Fax: (603) 382-3334

⊕ @TimberlaneRegional

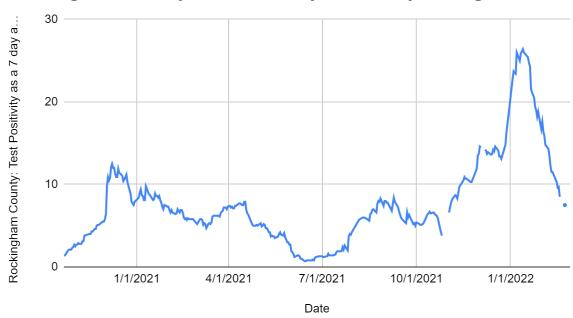
@TimberlaneRSD

2 @TimberlaneRSD

Rockingham: Community level of transmission- new cases per 100k pop. 14 day avg.



Rockingham County: Test Positivity as a 7 day average





30 Greenough Road, Plaistow, NH 03865 Voice: (603) 382-6119 Fax: (603) 382-3334

⊕ @TimberlaneRegional

@TimberlaneRSD

2 @TimberlaneRSD

Active cases in Atkinson (maximum), Active cases in Danville (maximum), Active cases in Plaistow (maximum), Active Cas...

- Active cases in Atkinson (maximum)Active cases in Danville (maximum)
- Active cases in Plaistow (maximum)
 Active Cases in Sandown (maximum)

Max total in the four towns

